

Săptămâna Geodeziei Românești Romanian Surveying Week

23-28 September 2019 Cluj-Napoca, Romania





CREATING AN INFORMATION SYSTEM FOR THE PREVENTION OF ROAD ACCIDENTS ACCESSIBLE TO THE GENERAL PUBLIC IN THE REPUBLIC OF MOLDOVA

Livia NISTOR-LOPATENCO¹, Dorina BUCATARI² and Alexandru PANTAZ³

¹Department of Civil Engineering and Geodesy, Technical University of Moldova.
²Royal Map, Chisinau, Republic of Moldova.
³ Department of Civil Engineering and Geodesy, Technical University of Moldova.



PURPOSE AND OBJECTIVES:



Purpose: Creating an informational system on road accidents accessible to the general public.

Objectives:

- elaboration and updating of the road accidents thematic map on the territory of the Republic of Moldova;
- analysis of road sectors and routes with the most road accidents;
- developing an interactive thematic map of accidents;
- generating textual and graphic reports and statistics on road accidents.



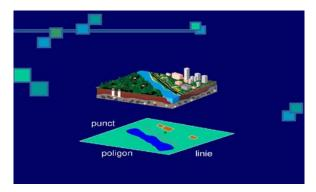


- ✓ GEOGRAPHIC INFORMATIONAL SYSTEM ON ROAD ACCIDENTS;
- ✓ ARCGIS PLATFORM, THE LEGAL FRAMEWORK, THE AUTHORITIES INVOLVED IN THE RECORDING OF ROAD ACCIDENTS;
- ✓ ONLINE ROAD ACCIDENT RECORD SYSTEM.

GEOGRAPHICAL INFORMATIONAL SYSTEM FOR ROAD ACCIDENTS



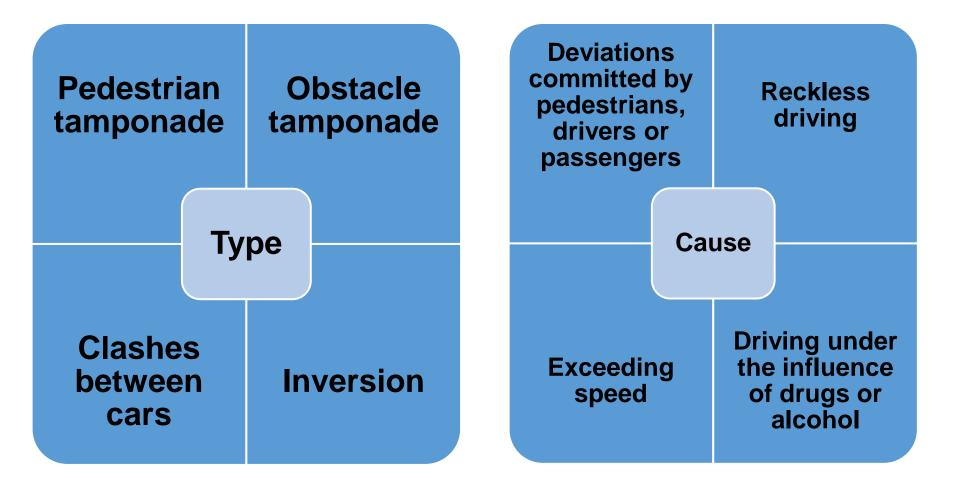






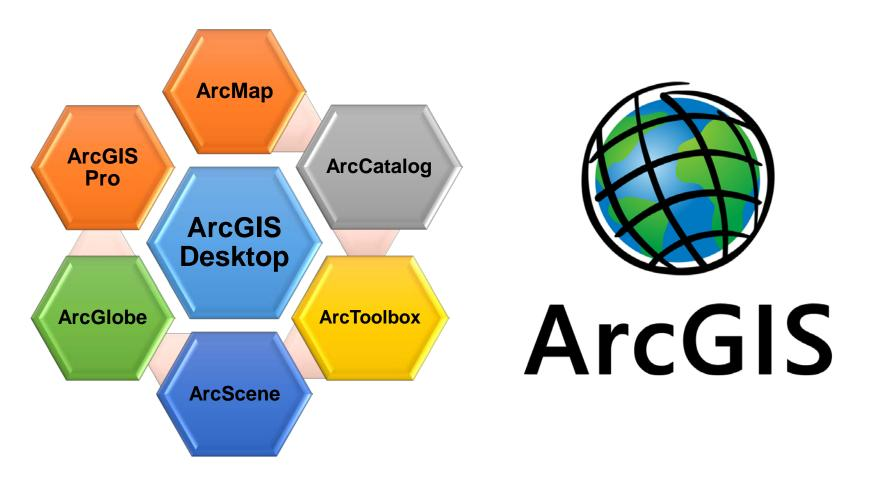
Law No. 254 of 17.11.2016 on INDS Directive 2007/2 / EC of 14.03.2007 INSPIRE





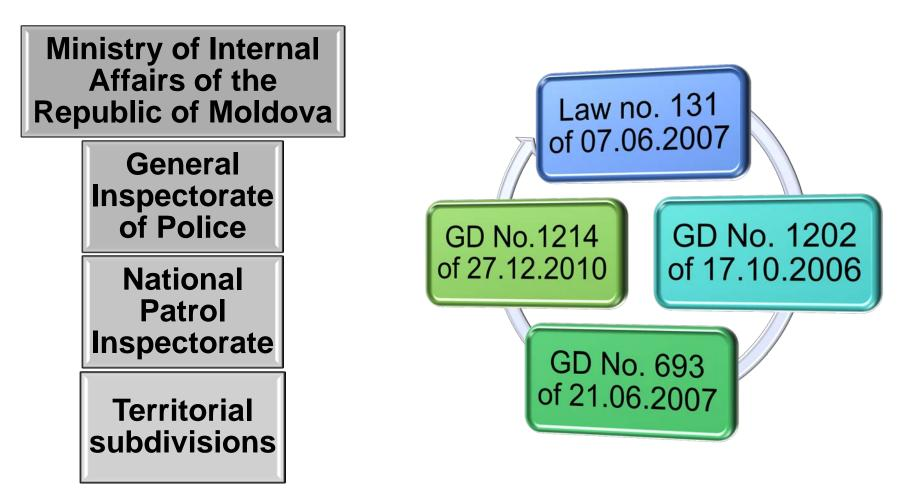
ARCGIS PLATFORM, LEGAL FRAMEWORK, AUTHORITIES INVOLVED IN THE EVIDENCE OF ROAD ACCIDENTS







COMPETENT BODIES AND LEGISLATION



Accidents occur in certain locations, which is why they have a geographic reference system. This system establishes the link between GIS and accident data.

GIS offers a number of analytical capabilities and features that can help improve traditional methods of processing and analyzing data on road accidents, such as :

- Database query and data display
- Spatial and network analysis
- GIS interoperability

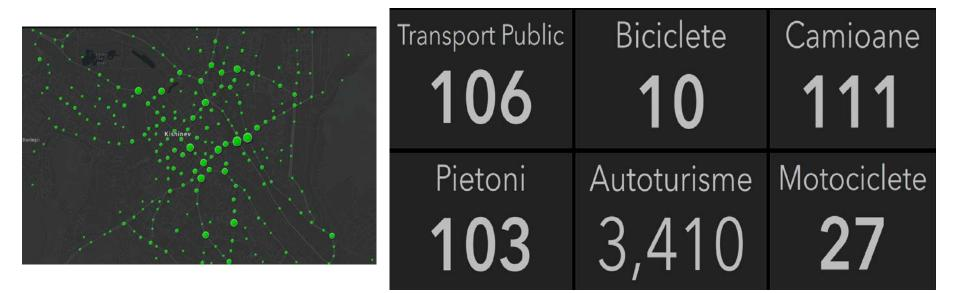




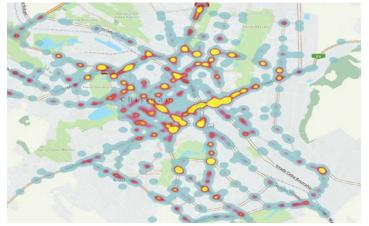
As a rule, information on road accidents is collected by the Road Police patrol inspector and kept in certain registers, which are stored in the Automated Informational System "State Register of Road Accidents". The state language is used when completing the report.

THEMATIC MAPS









Universitatea Tehnică a Moldovei

THE MAIN SOURCES OF INFORMATION

| Organul (| ID AR | Data | Ora - | Locul - | Tip AR - | Cauza AR | Deece | Trau * |
|-----------|-------|------------|-------|---|--|--|-------|--------|
| Aneni Noi | 54164 | 05.07.2018 | 23:55 | Tr. M 14 Brest-Briteni-Chiarau-Traspol-Odesa, km 313+800m | Tamponare cu obstacol de pe partea carosabila | Verespectarea distanței dintre vehicule | (| 0 |
| | 54165 | 05.07.2018 | 19:20 | s. Bubisca | Tamponare cu obstacei din afara caresabilului | Vezsigurare la schimbarea benzi, vitaj incorect | | 0 |
| | 54284 | 03.07.2018 | 18:00 | s. Bubiaca | Cocnie laterală | Neasigurare la schimbarea berui, viraj incorect | (| 0 |
| | 54153 | 11.07.208 | 07:20 | str. Sevorova | Cecnire cu vehicul staționat | Vezsigurare la schimbarea benzi, vitaj incorect | | 0 |
| | 54356 | 17.07.2018 | 14:00 | Tr. Chistrau-Tiraspol, km 28+600m | Irresi.re | Alte abateri comise de conducâtori auto | (| 0 |
| | 54307 | 19.47.2018 | 18:35 | Tr. Crisirau Traspol, km 39 | Cecnire laterală | Viteză neadecrată viebilitati, condiților, stuației rutiere | | 0 |
| Baadeesa | 54498 | 01.07.2018 | 1245 | Tr. 8-36 km 5+700 | Tamponare cu obstacol din afara carosabilului | viteră neadecrată vicbilitati, condiților, stuației nutiere | (| 0 |
| | 54500 | 16.07.2018 | 21:20 | str. I. Secrieru, 1, s. Abada | Tamponare cu obstacol din afara carosabilului | Imprudența adolescenților (16-18 ani) | | 0 |
| Băţi | 54409 | 12.07.2018 | 12:00 | st: Şiefan cel Mare, 48 | Cocnie laterală | Neasigurarea la schimbarea berui, aitaj incorect | (| 0 |
| | 54255 | 01.07.2018 | 16:40 | str. Igor Vieru, 135 | Tamponare cu obstacoi de pe partea carosabili | Vezsigurarea la schimbarea bonzi, vitaj incorect | | 0 |
| | 54280 | 05.07.2018 | 11:20 | Intersecția Tr. Rő - str. Sorocii | Cocnie laterală | Tierespectarea sermalebr sernaforului | (| 1 |
| | 54281 | 08.07.2018 | 09:00 | str. Strii, 3A | Tamponarea cidistului | Vezsigurare la schimbarea benzi, viraj incorect | (| 1 |
| | 54335 | 07.47.2018 | 13:30 | str. Voluntarilor, 1 A | Cocnire cu vehicul staționat | Neasigurare la schimbarea berui, viraj incorect | (| 0 |
| Brceni | 54190 | 09.07.2018 | 00:30 | s. Şrâuți | Tamponarea pietonior care circulou pe partea dreaptă a drumului | Stare de ebrietate alconica, adormire la volan | (| 1 |
| | 54383 | 09.07.2018 | 12:10 | str. M. Entrescu | Tampona ea colstului | Neasigurare la schimbarea berui, viraj incorect | | 0 |
| | 54301 | 18.07.2018 | 1345 | str. M. Eminescu | Cocnire cu vehicul staționat | Vezsigurare la schimbarea benzi, vitaj incorect | (| 0 |
| | 54418 | 17.47.2018 | 00:10 | s. Drepciuji | Tamponarea pietonior angajalji in traversare neregulamentară sau s | vit evă neadecrată vizbilitati, condiților, stuației rutiere | 1 | 0 |
| Cantemir | 5/202 | 01.07.2018 | 03:40 | Tr. R34 - drum de acces spre s. Tiganca | Tamponare cu obstacol din afara carosabilului | Stare de ebrietate alconica, adormire la volan | (| 0 |
| | 54419 | 18.07.2018 | 13:07 | str. Bois Gavan | Coonire ou vehicul staționat | Conducere imprudenta | (| 0 |
| Clupeni | 54292 | 04.07.208 | 18:15 | str. Tighinei | Cecnire tangențaă | Depapie neregulamentară | (| 0 |
| | 54294 | 05.07.2088 | 10:00 | str. N. Emhescu | Cocnire tangerițaă | Veasigurare la schimbarea berzi, viraj incorect | (| 0 |
| | 51238 | 01.07.2008 | 1345 | s Siata | Alte accidente cu participarea unui vehicul | Vezsigurare la schimbarea benzi, vitaj incorect | (| 0 |
| | 54380 | 12.07.2018 | 19:00 | s. Pervorraisc | Tamponare cu obstacol do afara carosabilului | Veasigurare la schimbarea benzi, vitaj incorect | - (| 0 |











INFOTRAFIC MOLDOVA



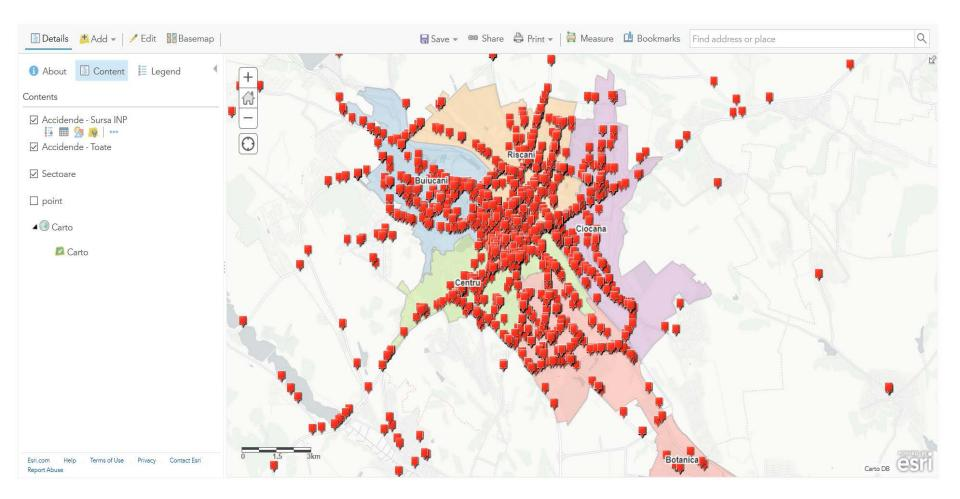
La intersecția străzilor:Ciuflea - București, este înregistrat accident rutier, care crează obstacol. CONDUCEȚI CU PRUDENȚĂ

⊙ 551 1



a Tehnică a Moldovei

CONTROL PANEL OF THE ROAD ACCIDENTS THEMATIC MAP



LAYER CONTROL



| Details 📑 Add 👻 🖊 Edit 🚦 Basemap | |
|--|---|
| 1 About 🗄 Content 🗎 Legend | |
| Accidente Editare | _ |
| asd 💽 Web Map by 1hartamd | C |
| Last Modified: February 11, 2019 (0 ratings, 0 comments, 464 views) | |
| More Details | |
| | |

| | 🔄 Details 🛛 💆 Add 👻 🛛 🖊 Edit 🛛 🔡 Basemap |
|--|--|
| | i About 🗄 Content 📙 Legend |
| | Legend |
| 🔄 Details 🛛 📩 Add 👻 🛛 🦯 Edit 🛛 📲 Basemap | Accidende - Sursa INP |
| 1 About 🗄 Content 🗄 Legend | • |
| ontents | Accidende - Toate |
| 🗹 Accidende - Sursa INP | • |
| _ | Sectoare |
| | Botanica |
| ☑ Accidende - Toate | Buiucani |
| | Centru |
| ☑ Sectoare | Ciocana |
| 📴 🥅 🧏 ••• 🗌 point | Riscani |
| ▶ ⁽) Carto | |

ATTRIBUTES OF THE POINT ADDED TO THE MAPURAL

| + | Accidende - Sursa INP | | |
|---|--|---|----------|
| 3/13/2018, 10:30 AM 2/13/2018, 2:15 PM 5/15/2018, 11:45 AM 5/2 12 | Sector * Data Înregistrării Accidentului * Locația Accidentului * Sursa Informației * Autovehicole * Camioane * Motociclete * Biciclete * | 12/30/1899 1:55:00 AM 0 0 0 0 0 0 0 0 0 0 0 | |
| 12/30/1899, 1:55 AM | Localitate * Foto * | | |
| 6/23/2018, 10:21 PM Ciocana | | | Carto DB |



ECONOMIC ANALYSIS OF THE WORK

Analyzing the digital product market, a comparative analysis was carried out between the indirect competitors, which could influence the demand for the road accident map mentioned in this paper.

| Strong points: | Weaknesses: | | |
|-------------------------------|--|--|--|
| - compared to other sources | - for using the map, a good | | |
| of information, this digital | internet connection is | | |
| map provides more details | required | | |
| about road accidents; | - the map user cannot enter | | |
| - no need to download third- | data on the map; | | |
| party applications to view | | | |
| the data; | | | |
| Opportunities: | Threats: | | |
| - the demand for this product | - if internet services are no | | |
| can become much higher, | longer provided, regular | | |
| compared to the products | map users can no longer | | |
| | | | |
| offered by the competitors; | use the product, which | | |
| offered by the competitors; | use the product, which results in a reduction in the | | |

CONCLUSIONS:



- ✓ Due to the GIS standards implemented both in the European Union and in the Republic of Moldova, it can be firmly said that this system of road accident records ensures the correctness of the information, the convenient display, for the consumer, of it, and, last but not least, the quality of the system;
- ✓ Thanks to all GIS skills, ways to prevent road accidents can be developed, and the population can have access to accident information at any time and anywhere;
- ✓ Although this online map has potential competitors, it remains a widely used product by the population and which has proven over time to be effective;
- No one can ever be guarded by a road accident. Therefore, any road traffic participant, regardless of whether he is a driver, passenger or pedestrian, must assume civic responsibility, know the rules, regulations and laws established by the competent bodies and circulate wisely.



LIFE HAS PRIORITY! THANK YOU FOR YOUR ATTENTION!